






 $_{
m WWW.arizonahighways.com}$  27






 $30\,$  MAY 2018





LEFT: Cardenas Butte and Escalante Butte rise above the Colorado River in the Grand Canyon. These features are below the South Rim's Desert Watchtower, near the eastern edge of Grand Canyo, lational Park. Adam Schallau ABOVE: As. Colorado's current streams over a gravel bar, the card's calm water mirrors the Canyon's sheer clifts. Lock Dykinga



The turquoise water of the Little Colorado River flows into the Colorado River at the edge of Marble Canyon. The Little Colorado's distinctive color is a result of its mineral content. Amy S. Martin

34 MAY 2018



ABOVE: The steep walls of Marble Canyon flank the Colorado River. This view is near the mouth of Nankoweap Creek, which empties into the Colorado. *Marc Muench* RIGHT: Toroweap Overlook offers a view of the Colorado about 3,000 feet below. Reaching this remote North Rim viewpoint requires a long drive on rough dirt roads in a high-clearance vehicle. *David Muench* 

