


PHOTO: Chase A. Fountain, TPWD JULY 2015 | texashighways.com 41





All over Texas, we've put reservoirs in places nature chose not to, and in so doing we've taken on the duties and responsibilities of parenthood. As any parent can tell you, it's not an easy job. Lakes fill with silt after heavy rains, become infested with invasive plants and animals, are drained by drought and thirsty urban lawns. We complain of their performance in dry times and accuse them of misbehavior when too much rain overfills them. We expect them to produce fish on demand, water everlasting, and fun never-ending. Like children, lakes are sometimes unable to live up to expectations. But oh, the joys when they shine.

Ask opinions on lakes from an angler who just pulled the biggest bass of his life from Lake Fork; or someone who's seen the sun rise over Lake Somerville from horseback; or jogged along White Rock Lake in Dallas; or paddled a kayak across Old Folks Playground on Caddo in morning fog.

They will tell you what lakes mean to us. They are us. We are them. We run through their waters. Their waters run through us.

TEXAS HAS ONLY TWO LARGE NATURAL LAKES, AND BOTH HAVE BEEN SOMEWHAT ALTERED BY HUMANS.

Lakes were built to be workhorses, but we've come to love them more as playmates. Recreation wasn't why most reservoirs were built. Lake Naconiche near Nacogdoches is a new breed: a lake built solely for recreation. It supplies no faucet, wards off no flood, waters no crop. And yet it fulfills a need as important as any of those. It waters our souls.

Naconiche, like other reservoirs, covers land once lived on and loved by people and wildlife, a reminder that lakes not only give, they take away. The loss of land cuts deep and reminds us that we are not the masters of water: Our need for water is master of us.

Like us, lakes get old, develop ills and infirmities, and need a helping hand now and again. One of the great challenges we face in the next halfcentury is keeping our lakes healthy and able to nourish future generations. Texas is a leader in a new movement, Friends of Reservoirs, designed to engage citizens and businesses in projects aimed at revitalizing aging reservoirs. You can learn more at www.waterhabitatlife.org.

The basic premise of Friends of Reservoirs is that our lakes, like our lives, are what we make them—and that neither can survive without the other.

We are bound by waters. ★

Larry Hodge is with Texas Parks and Wildlife's Freshwater Fisheries Center in Athens. He enjoys informing the public about recreational opportunities on Texas reservoirs. "It's a tough job," he says, "but you know \dots ."







This Is Living!

IN THE PINEY WOODS OF EAST TEXAS, SOME 80 MILES

CARLANTEN TO THE TOTAL TOTAL TOTAL

north of Houston, this 90,000-acre reservoir on the Trinity River is the second-largest lake wholly within the state borders—and a popular getaway for boaters and anglers. In 1976, a lucky guy named Charles Booth caught a 114-pound flathead catfish here, a state record. Each spring brings white-bass aficionados to the creeks that feed the lake, which also has healthy populations of striped and largemouth bass.

Camping options on the lake include 635-acre Lake Livingston State Park in Polk County (www.tpwd.texas. gov/state-parks/lake-livingston), and Wolf Creek Park near the town of Coldspring (www.trinityra.org/wolf-creek-park. htm), run by the Trinity River Authority. Established in 1977, the state park is extremely popular with travelers from Dallas and Houston especially. Surprisingly, it also sees its

share of international tourists hoping to add birds to their life lists. Interpretive ranger Joel Janssen says specialties include indigo buntings and redheaded woodpeckers.

The park store has been renovated and expanded, lakeside hiking trails have been upgraded, and more picnic tables and barbecue grills have been added to the day-use areas. Looking ahead, plans are on tap for an interactive nature center and updates to campgrounds and other facilities.

HUNGRY?
Try the Black N Bleu burger at the Funky Monkey Restaurant and Tavern in Coldspring

(936/653-8282).

Wolf Creek, a pleasant seasonal facility on the west side of the lake, opens from March through November and offers a swimming area, playground, boat ramps, and a marina and grocery. With the lake's 450-plus miles of shoreline, be sure to leave enough time to explore.

PHOTO: Kevin Stillman JULY 2015 | texashighways.com 47



WHITE ROCK LAKE

LESS THAN 10 MILES FROM DALLAS' downtown core. White Rock Lake is

to Dallas as Frederick Law Olmsted's famous Central Park is to New York City—a place where locals love to get away, but so iconic that visitors come from across the land to explore and play. The historic 1,100-acre lake was born in 1911, when city leaders dammed White Rock Creek to create a new source of drinking water. After some years of neglect, in 1995 the lake got a new lease on life when Dallas voters approved a \$9-million bond for its restoration.

Today, White Rock Lake has many fans. It has emerged an epicenter for family fun, fitness devotees, and nature lovers alike. "We are one of the largest urban lakes in the country," says Jennifer Hoesterey of the nonprofit White Rock Lake Conservancy, which fundraises on behalf of Dallas Parks and Recreation and sponsors events such as the spring Celebration! White Rock (usually in April) featuring food trucks and fun runs. "People come from all over to see what we have to offer."

Hoesterey estimates the lake sees 2 million visitors each year. Tourists and locals come to investigate a wide array of amenities, such as the Audubon-designed birding area, or to hike through the park's patches of wildlife-rich urban wilderness. A nearly 10-mile hike-and-bike circuit rings the lake as well. There is sailing and paddling and some fishing, but no swimming. Instead, rent a canoe,

kayak, or stand-up paddle board at the White Rock Paddle Co. Recent park projects, like new lighting, a new dog park, and renovations to a CCC pavilion, are almost completed.

Several hills, including Flagpole Hill—

popular on those rare occasions when

snowfall makes sledding possible draw picnickers in nice weather, but there's plenty of fun year-round. Check out www.dallasparks.org/ 235/White-Rock-Lake or www.whiterockdallas.org.

HUNGRY? Near White Rock Lake, BARBEC's classic in Dallas (214/321-5597).





SOMERVILLE LAKE

In the rolling hills near Brenham, the waters of Somerville Lake have long been a beacon to nature-lovers from Houston, Austin, and College Station, who have discovered the charms of this 11,630-acre reservoir born in the 1960s as a flood-control project. With 85 miles of shoreline, Somerville's current recreational options are numerous, with Texas Parks and Wildlife, the U.S. Army Corps of Engineers, and private marinas offering a fun variety on and off the water.

HUNGRY?

Grab a burger at GRUMP'S BAR & GRILL,

at Big Creek Resort

Marina and Camp-

ground in Lyons

(www.big-creek-marina.com).


There are 11 boat ramps around the lake, maintained by various entities. Along with a pair of state park units—Nails Creek and Birch Creek, connected by the 13-mile Lake Somerville Trailway, open to horses, hikers, and mountain bikers (part of a larger system of trails that extends more than 37 miles)there are three Army Corps parks at Rocky

Creek, Yegua Creek, and Overlook Park. These parks all offer camping year-round and easy lake access for anglers and boaters of all stripes. In addition, a pair of lakeside marinas offers accommodations, Lake Somerville Marina and Campground (www.lake somervillemarina.com) and Big Creek Resort Marina and Campground (www.big-creek-marina.com). Both rent jet skis for folks who want to supercharge their stay with aquatic motorsports.

Both marinas also have swimming beaches, RV hookups, lakeside cabins, and a variety of tent campsites. Somerville Marina has a well-stocked store with plenty of fishing supplies. For explorers looking for a backcountry adventure, the TPWD trails connecting Wolf Pond and Newman's Bottom visit primitive campsites.

Note: At press time, the lake's parks and facilities were closed due to flooding. Check the status at www.tpwd.texas.gov/stateparks/lake-somerville or www.swf-wc.usace.army.mil/somerville.





Jekyll and Hyde

CANYON LAKE

THE WALL OF CANYON DAM RISES 224 FEET ABOVE THE

stream below, dividing the Guadalupe River into something like Dr. Jekyll and Mr. Hyde. Below the dam, anglers cast for rainbow trout (stocked during the winter), and tubers float in the cool, swift current on hot summer days. Above the dam, however, the flat surface of this favorite Hill Country destination is like another world, dominated by an 8,000acre lake that's bordered by forested ridges.

Since its creation in 1964, Canyon Lake has been a popular retreat for residents of San Antonio and Austin, whether finding haven at lake houses or campgrounds. The U.S. Army Corps of Engineers (www.swf-wc.usace.army.mil/

canyon) manages Canyon Lake with the Guadalupe-Blanco River Authority and operates eight parks, including four with camping and two with group shelters, as well as beaches and boat ramps. There are lighted fishing piers on both sides of the lake, and Canyon Lake Marina rents ski boats, pontoon boats, kavaks, and wave runners (www.canvon

HUNGRY?

Catch spectacular

lake sunset viewsalong with barbecue. burgers, and tacoson the patio at BAJA BBQ SHACK at Canyon Lake Marina (www.bajabbq shack.com).

lakemarinastx.com). Canyon Lake also has an active sailing scene, with seasonal races, regattas, and a variety of courses for those new to the sport; the Lake Canyon Yacht Club and Hill Country Yacht Club can get you started.

Built to protect downstream communities from disastrous floods, Canyon Dam was put to the test in 2002 when three feet of rain in one week forced water over the emergency spillway for the first time since the dam was built. The flow of water and debris carved through the 110-million-year-old Glen Rose limestone, creating what is now known as Canyon Lake Gorge. The Gorge Preservation Society (www.canyon gorge.org) offers regular three-hour educational tours of the scoured spillway with stops to view dinosaur tracks, spring-fed pools, waterfalls, and all manner of rock formations, from ancient aquatic channels to the Balcones Fault, geodes, and the fossils of ancient sea organisms like bivalves and gastropods.

HUNGRY?

Fried catfish and pecan cobbler are staples at A.J.'S FISH HOUSE in Alba (903/473-4198).

TIFFANY's Restaurant at Lake Fork Marina in Alba (903/ 765-2087) specializes in steaks and housemade pies.

making it a national magnet for anglers, who also come for the impressive white bass runs and plentiful crappie.

THE LAKES ISSUE

"I WASN'T THE ONLY ONE HERE TO CRACK 100 POUNDS ON 15 BASS, so that just tells you how strong and how well-managed this lake is." That's what world-champion bass fisherman Keith Combs told reporters after his record-breaking, three-day catch on Lake Fork in 2014. "There aren't many places we fish on the pro tours where that happens," added Combs, who walked away with a purse of nearly \$150,000. Construction on the 27,000-acre reservoir began in 1975, when the Sabine River Authority dammed Lake Fork Creek and its adjacent

Fish Like A Pro

tributaries about 70 miles due east of Dallas. The goal was to provide area industry and local municipalities a steady water supply, but before the dam was even closed in 1980,

the Texas Parks and Wildlife Department had already introduced fast-growing Florida

largemouth bass to the waterway. It was soon

apparent that conditions were right for trophy

sized fish. In 1992, an angler landed a state-

record bass weighing more than 18 pounds.

To date nearly three-quarters of the state's

50 biggest bass have come from Lake Fork,

LAKE FORK

The Sabine River Authority maintains four boat ramps and a dayuse area (www.sra.dst.tx.us) along the shores of the fork-shaped lake. The park also has a fishing pier, naturally, and outside the park, nearly 20 private campgrounds, marinas, and RV parks offer accommodations ranging from hotel-motels to tent sites. One of my favorites is the Lake Fork Ranch (www.lakeforkranchresort.com), which boasts a camp-record lunker weighing 10.18 pounds. That might not be enough to land you in the record books, but a trip to Lake Fork could provide the catch of a lifetime.

50 texashighways.com | JULY 2015



HUNGRY?

Fill up on wood-

smoked meats at ZIMMERHANZEL'S BBQ

(www.zimmer

hanzelsbarbeque. com) in Smithville, less

than five minutes from

Buescher State Park.



THE VALUE OF CERTAIN GEMS COMES FROM THEIR PURITY. rather than their size. Such is the case of 20-acre Buescher Lake, hidden within the Lost Pines region a mere 45 miles east of Austin. As the centerpiece of Buescher State Park (www.tpwd.texas.gov/state-parks/buescher), the

pond remains a peaceful escape from the rigors of urban life, catering to canoes and kayaks (rentals available). Swimming is not allowed, but the fishing can be good for bass, catfish, crappie, perch, and rainbow trout during the winter. Eight miles of hikeand-bike trails wind through the park's woodlands of loblolly pine and cedar elm trees.

Separated from the Piney Woods of East Texas by 100 miles, the loblolly forests of the Lost Pines have flourished in the area's sandy soil for

millennia. Devastating wildfires in 2011 spared Buescher State Park but consumed most of neighboring Bastrop State Park (five times the size of Buescher at 6,000 acres). Buescher and Bastrop state parks together cover 11 square

> miles of Lost Pines habitat, and they're linked by Park Road 1C—one of the state's most scenic stretches of pavement. Its still-mostly-shaded 13 miles provide an up-close view of the burned forest in recovery. Despite some substantial hills, it's a cyclist-friendly stretch, which lends itself to frequent stops for wildlife watching, including 250 species of birds, deer, bobcats, and more. By visiting the area, you can help the Lost Pines recover—making sure that this little slice of paradise is around for generations to come.



Beauty and the Brush **CHOKE CANYON RESERVOIR**


An oasis among the rolling brush country of the South Texas Plains, Choke Canyon Reservoir and the Frio River Valley have been drawing visitors for nearly 13,000 years. Archeological evidence collected along the Frio River, dammed in the 1980s to secure drinking water for Corpus Christi, indicates that hunter-gatherers likely crossed the region in pursuit of bison and perhaps mammoth. These days, though the lake has dropped significantly due to drought, its shores still draw visitors for fishing, spotting wildlife, and reflecting on the subtle beauty of the surrounding thickets of mesquite and blackbush acacia.

Most of the reservoir action takes place at the Calliham Unit of Choke Canyon State Park (www.tpwd.texas.gov/state-parks/choke-canyon),

located 12 miles west of Three Rivers (named for the nearby junctions of the Frio with the Atascosa and the Nueces). The 1,100-acre park has a swimming area, volleyball court, and softball diamond, as well as screened shelters and a mix of walk-in and drive-up campsites. The state park's South Shore Unit is open only for day use; at press time, the south shore boat ramps were closed.

Canyon State Park The lake, 40-square-miles when full, has proand Three Rivers. duced truly impressive black bass, with the record pegged at 15.45 pounds, several smallmouth buffalo in the 40- to 50-pound range, and the second-largest alligator ever recorded in the state—a 14-foot, 3-inch bull gator weighing 800 pounds taken in 2013 in the James E. Daughtrey Wildlife Management Area, along the reservoir's upper reaches.

While not everyone may appreciate Choke Canyon's claim as the westernmost common occurrence of the American Alligator, it's worth noting that the American Birding Association has identified the reservoir as important bird habitat. The area is the northernmost range for several Mexican species, as well as home to the crested caracara and Rio Grande turkey. Even so, a life list is not necessary to celebrate this special place.



HUNGRY? The name says it all at PEPE BOUDREAUX'S

TEXMEXICAJUN GRILL

located on Texas 72



Devilishly Fun!

INKS LAKE

Amid the granite bluffs of Inks Lake stands its most popular feature: a heavenly swimming hole by the unlikely name of Devil's

Waterhole.

Located about 90 minutes northwest of Austin, the 800-acre Lower Colorado River Authority reservoir enjoys fairly constant levels, meaning that if you're daring enough to make the leap off the nearby rocks, you will find plenty of water on splashdown. The waterhole lies below a small canyon that forms part of the eponymous Inks Lake State Park (www.tpwd.texas.gov/ state-parks/inks-lake), and after a decent rain or during wet times of the year you can explore the waterfalls of Valley Spring Creek as well.

Fishing and boating are other popular activities on the lake, so jumpers should look before

HUNGRY? Fuel up and cool down with burgers and snow cones at SWEET MARLEY'S, Inks Lake State Park's

new food vendor

(512/793-2223).

they leap. You can rent a canoe, paddleboat, or kayak at the park store, or take advantage of the jutting fishing piers along the shoreline. Thanks to a large no-wake zone, Inks Lake is a great place for families and novice paddlers to work on their

flat-water skills. Bass, crappie, and catfish all call these waters home.

The 1,200-acre state park also has an extremely popular campground, as well as cabins to rent, and about seven miles of hiking trails. Local wildlife includes white-tailed deer, bobcats, and birdlife such as wild turkey, osprey, bald eagle, and assorted songbirds. Additional entertainment can be found at Inks Dam National Fish Hatchery (www.fws.gov/ southwest/fisheries/inks_dam/visitor.html), and Longhorn Cavern State Park (www.tpwd. texas.gov/state-parks/longhorn-cavern). Yearround, the remarkable cave stays a constant 68 degrees. Both facilities open daily.

Meanwhile, it's just a mile-long paddle from the park beach to the heart of the Devil's Waterhole, which also makes this a popular full-moon adventure. The park hosts canoe clinics as well, but whether you hoof it or paddle to the waterhole, it's a spot all Texans should soak up at least once.





Natural Appeal

ADDO LAKE

Most major lakes in Texas are in truth reservoirs created for power generation, flood control, or to provide drinking water to nearby towns and cities. Not so Caddo Lake, which despite minor human manipulations, is one of the state's two naturally formed large bodies of freshwater—a crazy-quilt of bogs, oxbows, ponds, and seeps covering some 26,000 acres spanning the Texas-Louisiana boundary.

To journey into Caddo Lake's mossy, cypress-studded primordial landscape is to travel through history. The Caddo Indians who gave their name to the site settled in the area hundreds of years ago, and attributed the formation of the lake to a giant flood.

These days, access is easily attained through public lands such as 484-acre Caddo Lake State Park (www.tpwd.texas.gov/state-parks/caddo-lake) near Karnack, a well-loved destination that features a canoe livery, campgrounds, and historic cabins constructed by the Civilian Conservation Corps. Nearby are two other natural areas—the 8,000-acre Caddo Lake Wildlife

Management Area and slightly larger Caddo Lake National Wildlife Refuge. Taken together, these three areas form one of the most diverse habitats in the state, home to more than 220 bird species, more than 45 mammal species, and about 90 species of reptiles and amphibians.

A 50-mile water maze comprising 10 Texas Parks and Wildlife paddling trails along Big Cypress Bayou and Caddo Lake offers a chance to get close to the wildlife. The main zone for services is around the town of Uncertain. About six miles

.....

HUNGRY?

Try RIVER BEND Restaurant in Karnack (www. riverbendoncaddo.com) for fried alligator and catfish.

BIG PINES LODGE in Karnack has outdoor picnic tables with a view of the lake (www. bigpineslodge.com). outside of town, John and Diane Winn of Caddo Outback Backwater Tours (www.caddolake tours.com) offer an array of trips from photo safaris to romantic cruises. Crip's Camp Marina (www.cripscamp.com) has outboard motorboats and canoes for rent by the day or half-day.





Make Friends

LAKE AMISTAD

WHEN AMISTAD DAM WAS COMPLETED IN THE fall of 1969, more than 100 square miles on the borderlands of Mexico and Texas west of Del Rio were flooded to create Lake Amistad, which is fed by the Rio Grande, Pecos, and Devils rivers. Constructed as an international project—the name "amistad" means friendship in Spanish—the lake has a national reputation as a black bass fishery, so you'll find tournaments taking place year-round. While lake levels suffered in recent

years due to drought, recent rains and releases from Mexico's Rio Conchos upstream have helped raise water levels and restore many access points. "We're like a sleeping giant that's just waiting to be discovered," says Amistad National Recreation Area ranger Greg Garetz (www.nps.gov/amis/index.htm).

A variety of National Park Service camps and boat ramps dot the north shore of the lake, the most popular being the Diablo East Marina. Boat rentals are available at Rough Canyon Marina, including kayaks, bass boats, and pontoon boats. Seminole Canyon State Park (www.tpwd.texas.gov/ state-parks/seminole-canyon) offers a chance to see primitive rock art that dates back more than 4,000 years. With a little more than 2,000 acres, the state park represents a cross-section of the barren Tamaulipan Shrubland, exotic Chihuahuan Desert, and dramatic Edwards Plateau ecosystems that define the area around the reservoir.

In addition to swimming areas at Governor's Landing and Diablo East, Lake Amistad offers some of the best freshwater SCUBA spots in Texas. A quarter mile from Diablo East, a cove has been blocked off from boats for divers, says Garetz, and the lake features some dive spots that descend more than 100 feet, offering views of underwater cliffs and lots of bass and catfish.

ICON BAR & GRILL

serves nachos,

The private outfitter Amistad Aqua Adventures (www.amistadaqua-adventures.com) offers guided weekend trips and training. Viewed from the surface or beneath, the lovely lake will take your breath away.



56 texashighways.com | JULY 2015 | texashighways.com | JULY 2015 | texashighways.com | ST



Play at PK!

POSSUM KINGDOM LAKE



THE DAM THAT HOLDS POSSUM KINGDOM

Lake, a reservoir on the Brazos River, was the launch spot for the late Texas author John Graves when he took the canoe trip that would become the basis of his 1960 book Goodbye to a River, a classic work of Texas naturalism and history. In June 2014 and May 2015, when the Red Bull Cliff Diving World Series arrived at the lake, the extreme divers added a new chapter to the Possum Kingdom story as they leapt from the 100-foothigh Hell's Gate formation, drawing gasps and cheers from a crowd gathered in a flotilla of boats and floats. (The cliff diving series is expected to return in 2016.)

As the thousands of fun-seekers from the Dallas-Fort Worth area who visit "PK" already know, this 20,000-acre lake is a mecca of water recreation for everyone from nature-lovers to dare-

HUNGRY? Stock up on picnic supplies, flip-flops, and bait at THE TRADING POST on

the peninsula (www.

pktradingpost.com).

devils. Located about 90 minutes northwest of Fort Worth, Possum Kingdom is a bright-blue beacon for landlocked beachgoers, bass masters, water-skiers, and bird watchers. The nearby woodlands are recovering from the wildfires that struck in 2011,

and spring rains have nearly filled the lake after years of low levels. Conditions are ripe to explore the 16 miles of Brazos River Authority hike-andbike trails around the shore (www.brazos.org). The trail network also features campgrounds and swimming holes, while shutterbugs will want a camera to capture views from scenic lookouts.

Nestled in the hills of Palo Pinto County, Possum Kingdom State Park (www.tpwd.texas.gov/ state-parks/possum-kingdom) offers swimming, hiking, biking, and canoe rentals, as well as campsites and air-conditioned cabins. If all that activity leaves you in need of more luxury, The Inn at The Harbor (www.harborliving.com) offers an upscale alternative.

Even if you don't have time to explore the John Graves Scenic Riverway below Morris Sheppard Dam, we're betting you will have a tough time saying farewell to Possum Kingdom.





Texomaland

12

LAKE TEXOMA

CONSTRUCTED IN 1944 BY THE ARMY CORPS OF Engineers on the Texas-Oklahoma border, Lake Texoma (www.laketexoma.com) ranks as the 12th largest lake in the United States, and provides a getaway for 6 million travelers a year. Despite the fact that twothirds of the 75,000-acre reservoir is in Oklahoma, the majority of visitors make the short run from the Dallas-Fort Worth metroplex about an hour to the south.

For newcomers to Texomaland, as it's sometimes called, a good first stop is Eisenhower State Park (www.tpwd.texas. gov/state-parks/eisenhower) near the town of Denison. Named for the five-star general and 34th President of the United States, who was born in Denison, the state park opened to the public in 1958. The park has hiking and biking trails, as well as a threemile ATV course that winds through a nearby forest (permit required), but water-based recreation is the name of the game. Inside the park, the Eisenhower Yacht Club Marina offers full services to

private boat-owners (www.eisenhower yachtclub.com) and also has a public rental fleet of stand-up paddle boards, kayaks, and pontoon boats. You'll also find fishing supplies, night crawlers, and snacks.

"People mostly come in for fuel and ice cream," says longtime yacht club employee Dakota Brooks, who says their busiest time of year runs from Memorial Day through Labor Day. People also fish for crappie and striped bass—Texoma is the rare large lake with a spawning population of stripers—as well as catfish. In 2004, a state-record 121.5pound blue catfish was caught on the lake near Hagerman National Wildlife Refuge (www.fws.gov/refuge/hagerman). With activities such as hiking and wildlife-viewing, the refuge offers landlubbers plenty of choices. But to paraphrase Ike: Water is the treasure of these lands—"our most valuable, most prized, most critical resource."



HUNGRY? See www.lake

com for restaurant



From Bats to Bikes

LADY BIRD LAKE

HUNGRY?

The Four Seasons

rant offers patio dining with views of the lake. A daily

Hotel's TRIO restau-

happy hour features half-price wines

LADY BIRD LAKE IN AUSTIN—THE COLORADO

River impoundment formerly known as Town Lake—has long been a treasured recreational resource for the Texas capital. Five miles long and now outlined with a circle of trails extending 10 miles, the urban oasis draws more than a million visitors a year. Regulars include runners, cyclists, and anglers pursuing everything from red-eared sunfish on a fly to giant carp with specialized bait. In 2014, a New Braunfels fisherman caught a 13-pound largemouth bass in these waters, a lake record.

(www.triorestaurant Paddling vies for popularity on Lady austin.com). Bird Lake, which has eight public access points for boaters and is home to an 11-mile Texas Parks and Wildlife paddling trail. Public rowing docks (www.rowingdock.com and www.texasrowingcenter.com) offer canoe

and kavak rentals. Standup paddling (SUP) is so widespread in Austin that, according to Outside magazine, the city recently claimed the title of "SUP Capital of the World." Outfitters such

> as Austin Paddle Sports (www.austin paddlesports.com) promote night trips, weekly SUP'n'sip happy hours, and waterbound "board meetings."

Although swimming in Ladv Bird Lake itself is forbidden, iconic Barton Springs Pool, located in 358-acre Zilker Park, which also adjoins Lady Bird Lake, is one of the most famous swimming holes in the state. A constant average temperature of 68-70 degrees makes the 1,000-foot-long pool a magnet for

swimmers, especially in the heat of summer. It's all part of a legacy that surely would have pleased the Texas-born First Lady. \star

A graduate of the University of Michigan, Dan Oko knows a thing or two about great lakes.

After reporting this story, he has some new favorites.

PHOTO: Will van Overbeek To order a print of this pho PHOTO: Michael Amador JULY 2015 | texashighways.com